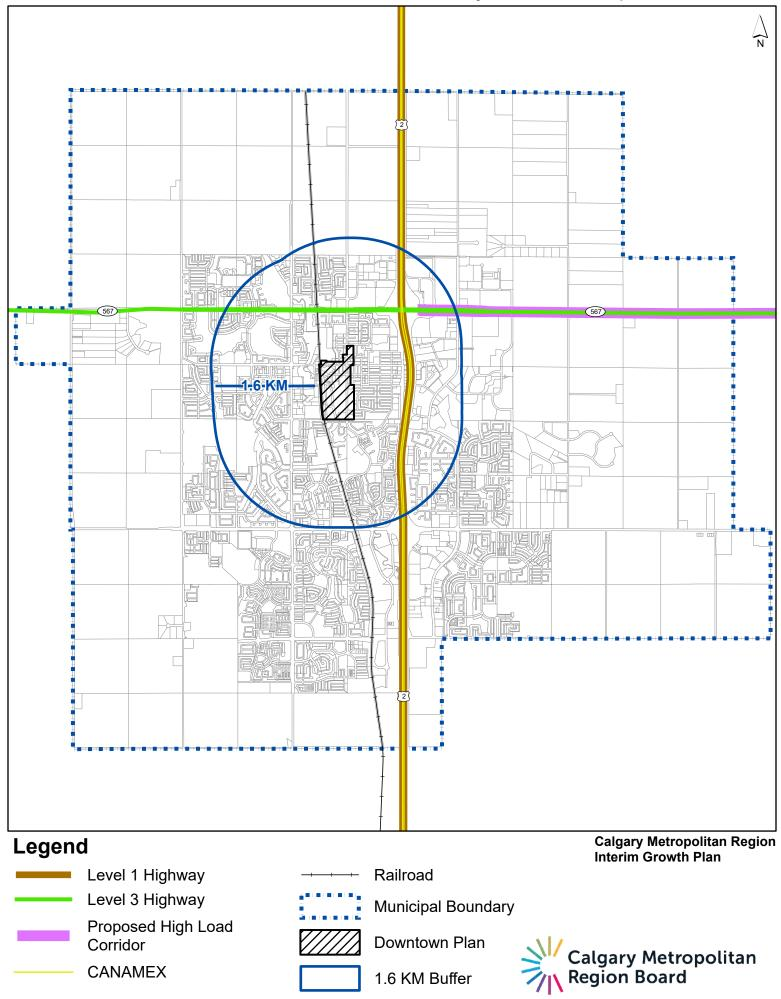
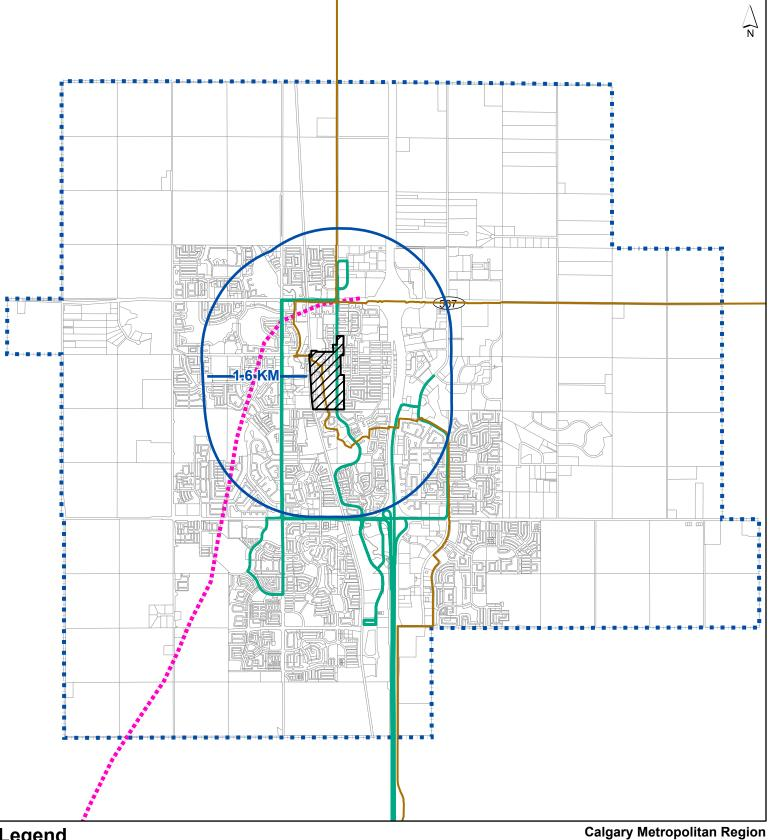
APPENDIX

CMRB Alignment





Schedule 3: Mobility Corridors - Transportation and Trade



Schedule 4: Mobility Corridors -- Transit and Active Transportation

Legend

- Potential Higher Order Transit
- Great Trail
 - **Exsiting Intermunicipal** Transit



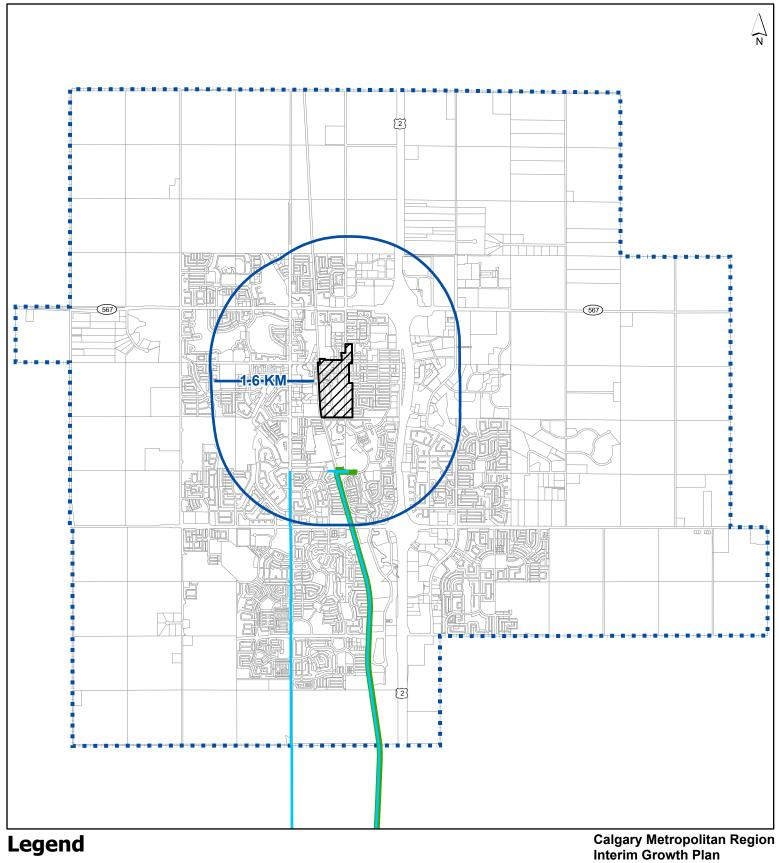
Municipal Boundary

Downtown Plan

1.6 KM Buffer



Interim Growth Plan





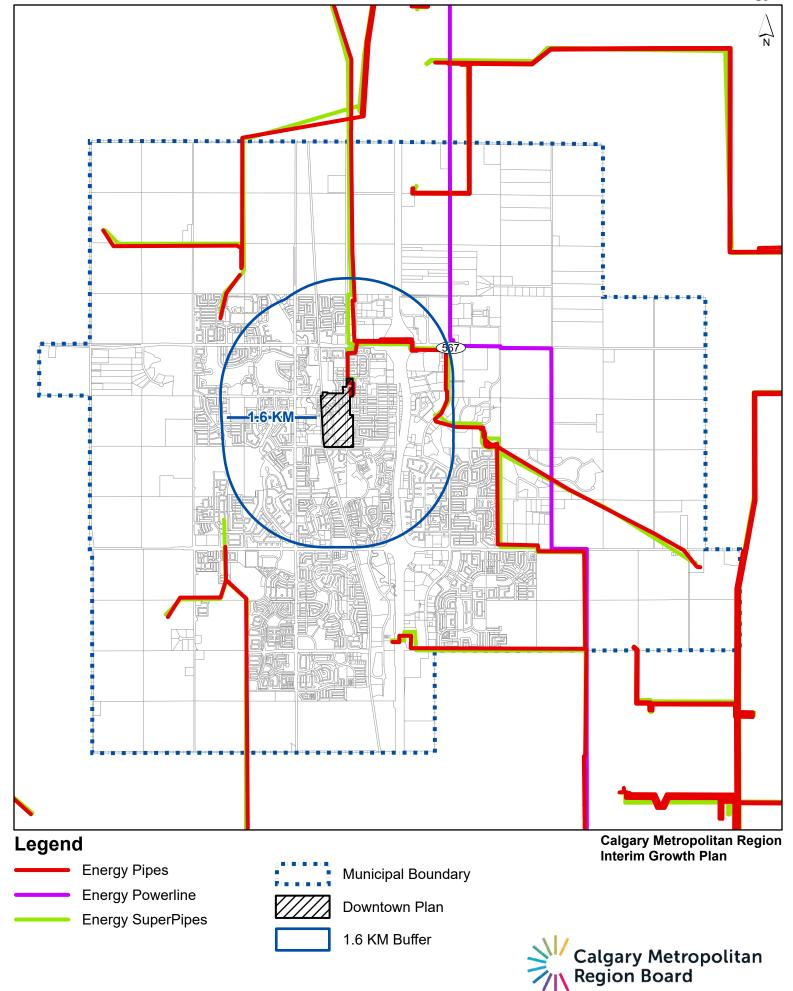
Intermunicipal Wastewater Transimission Lines Municipal Boundary Downtown Plan



Calgary Metropolitan Region Board

Schedule 5: Transmission Corridors - Water and Wastewater

Schedule 6: Transmission Corridors -- Energy





Calgary Metropolitan Region Board

Suite 305, 602-11 Ave SW Calgary, AB | T2R 1J8 403-213-6875 Itipman@calgarymetroregion.ca

Liisa Tipman Director of Regional Planning

Dear Liisa,

This letter provides support from Airdrie City Council for the CMRB alignment maps complementing our IREF application for **Our Core Strategy: A Revitalization Plan for Downtown Airdrie**. This is an Area Redevelopment Plan (ARP) for which Council gave two readings as Bylaw No. B-01/2022.

Sincerely,

Peter Brown

Peter Brown Mayor, City of Airdrie 403.948.8820 mayor@airdrie.ca

carbon copy – City of Airdrie Council Greg Clark, CMRB Chair Jordon Copping, CMRB Chief Officer Paul Schulz, City of Airdrie Chief Administrative Officer

enclosed –

CMRB Alignment Maps for Our Core Strategy: A Revitalization Plan for Downtown Airdrie (Bylaw No. B-01/2022)

Genesis Place 800 East Lake Blvd NE Airdrie, AB T4A 2K9 F: 403.948.0604 City Hall 400 Main Street SE Airdrie, AB T4B 3C3 F: 403.948,6567 Tel: 403.948.8800 1.888.AIRDRIE airdrie.ca Parks/Public Works 23 East Lake Hill NE Airdrie, AB T4A 2K3 F: 403.948.8403 Municipal Enforcement 2 Highland Park Way NE Airdrie, AB T4A 0R1 F: 403.948.0619

